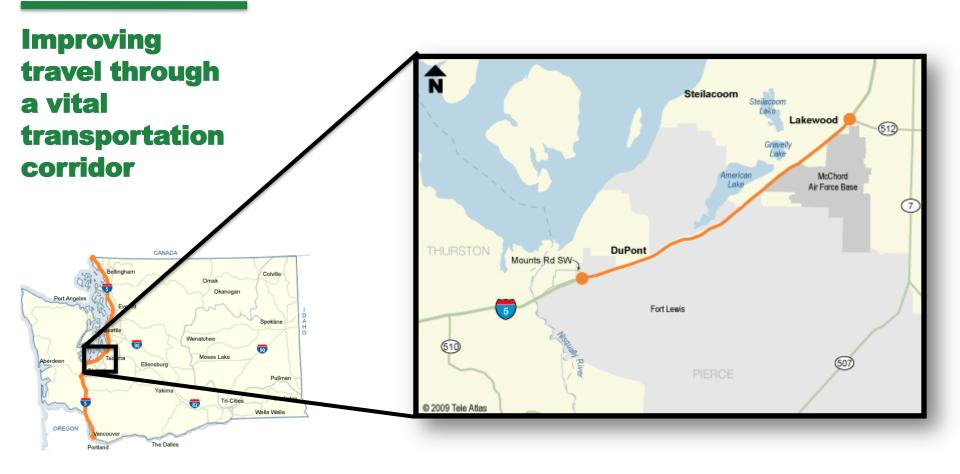
I-5: SR 510 to SR 512 Joint Base Lewis-McChord Vicinity

Paula J. Hammond, P.E. Secretary David L. Dye, P.E. Deputy Secretary Steve Reinmuth Chief of Staff

Kevin Dayton Olympic Region Administrator

Joint Transportation Committee April 18, 2012




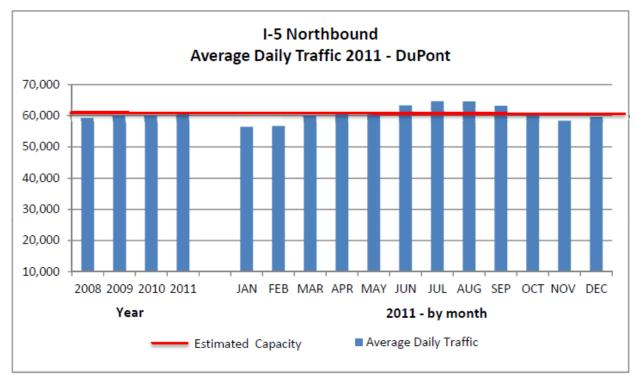


The heavily-traveled section of I-5 between Thurston and Pierce counties regularly experiences traffic demands that exceed its capacity.



More demand than capacity





Without improvements, I-5 can no longer handle daily traffic demands.



Three-prong approach for managing congestion

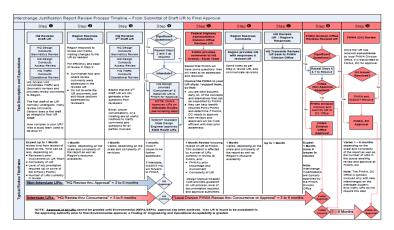




Operate efficiently



Manage demand



Add capacity <u>strategically</u> Interchange Justification Reports (IJRs) – complex studies for improvements.

City of Cakewood















Efforts and Improvements

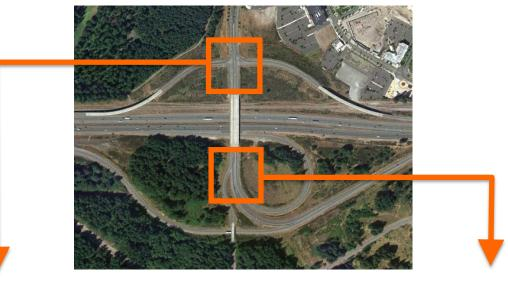
2003 – Labor Day 2010

Studies and Reports

- Interchange Justification Report for Center Drive: July 2010
- Center Drive Study: 2005 -2009
- Lakewood Study: 2005-2008
- Interchange Justification Report for Thorne Lane: 2003-2005



Improved interchange at **Center Drive** moves more cars



SB Ramp

Before





NB Ramp/Center Gate

Before





Efforts and Improvements

Post Labor Day 2010



















Efforts and Improvements

Post Labor Day 2010















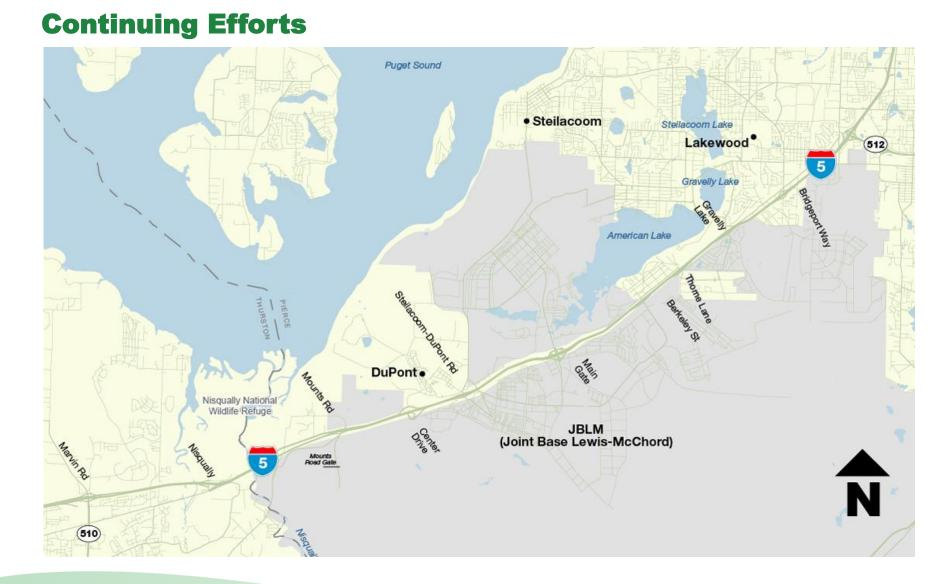




City of Lakewood



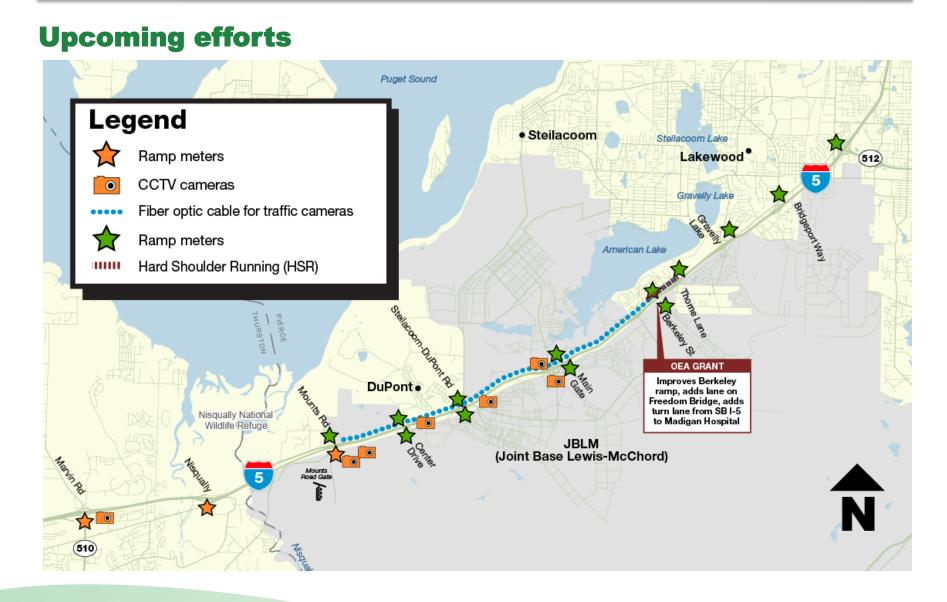















Next Steps

The 2012 Legislature provided \$5.85 million for the following Interchange Justification Reports:

- Thorne Lane
- Berkeley Avenue
- Main Gate
- Steilacoom-DuPont Road



The reports will detail precise needs and data that will guide improvements.



Future steps

Work Item

Extend PSRC Demand Model to SR 510

Widen Freedom Bridge and other improvements at Berkeley St. I/C (OEA grant)

Install ramp meters and signal at Mounts Gate; implement hard shoulder running and other improvements to local network. (TIGER III)

Evaluate and update work previously done on Thorne Lane I/C

Develop an overall corridor plan and environmental assessment, prepare Interchange Justification Reports

Construct Thorne Lane I/C and Gravelly Lake-Thorne connector

Build fourth lanes between Berkeley St. and Thorne Lane I/C

Construct Steilacoom-DuPont I/C

Build the fourth I-5 lanes from Main Gate to Berkeley Street I/C

Construct improvements to Main Gate I/C

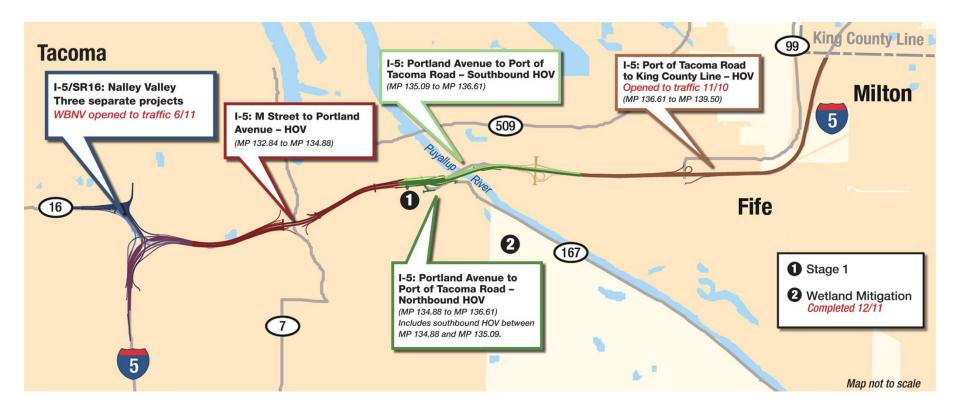
Build the fourth I-5 lanes from Main Gate to Steilacoom-DuPont I/C

Replace Berkeley Street I/C



Tacoma/Pierce County HOV Program











I-5/SR 16: Westbound Nalley Valley Opened to traffic in June 2011 \$183 million







I-5/SR 16: Eastbound Nalley Valley Under construction through 2014 \$115 million (includes \$6.2M ARRA funds)








I-5/SR 16: HOV Connectors Ad –2020, Construction – 2020-2022 \$213 million





I-5: M Street to Portland Avenue – HOV Ad – Fall 2013, construction – 2014 – 2017 \$191 million







I-5: Portland Avenue to Port of Tacoma Road – HOV Northbound Ad – 2012, Northbound construction – 2013-2015 \$311 million (includes Stage 1 and Clear Creek wetland)







I-5: Portland Avenue to Port of Tacoma Road – HOV Southbound Ad – 2015, Southbound construction – 2015-2018 \$222 million

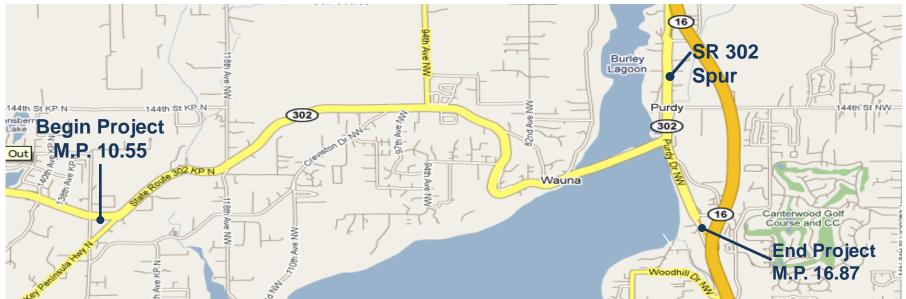




I-5: Port of Tacoma Road to King County Line – HOV Opened to traffic in 2010 \$58 million (included \$35M ARRA funds)



SR 302 - Key Peninsula Highway to Purdy Vicinity - Safety & Congestion



Project Scope: Improve safety on 6.23 miles of SR 302 by removing trees and other fixed objects within Right of Way, adding turn lanes at 118th Ave and Goodrich Drive, added rumble strips, sight distance improvements and construction of pullouts.

Schedule: Construction starts Spring 2014. Completion fall 2015

Budget: Total project cost \$6,495,000



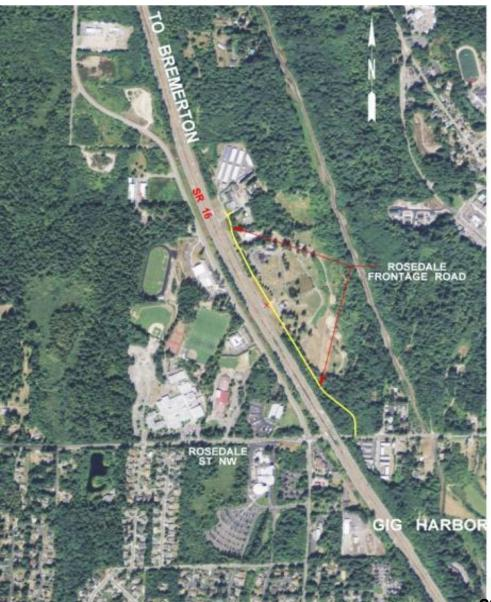
SR 16 / Rosedale St. NW Vicinity – Frontage Road

Scope: Construct a frontage road to eliminate the existing atgrade intersections on SR16 as shown.

Schedule: Complete hydraulics report, identify Right of Way needs and move preliminary design to 90% then shelve project in May 2012 pending additional funds.

Budget:

Total funding to date \$423k. Estimated total project cost \$5,237,000.



For more information

Kevin J. Dayton, P.E.

Region Administrator (360) 357-2605 kevin.dayton@wsdot.wa.gov

<u>www.wsdot.wa.gov/projects/i5/lewismcchordimprovements/</u> and <u>www.tacomatraffic.com</u>

