
SR 519 Intermodal Access Project



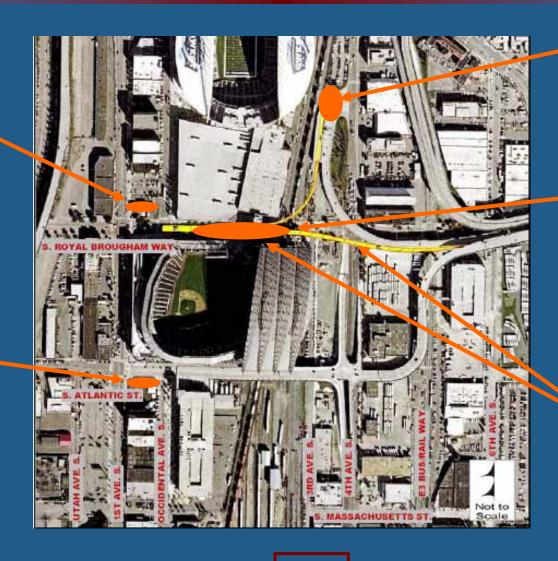
July 2006



Original Phase 2 Design

Pedestrian, plaza site

Pedestrian plaza site



Access to exhibition center parking garage

South Royal Brougham Way westbound connection from I-5 and I-90

Pedestrian access over railroad

1994 1995 1996 1997 1998 1999 2000 2001

Changes Since Phase 2 was Originally Designed

Hotel at First, and South Royal Brougham Way under construction

Alaskan Way Viaduct replacement

Phase 1 surface street improvements

Changing and increasing freight needs



Proposed changes to area land use

King Street
Expansion:
More rail lines
will cross
South Royal
Brougham
Way

Amtrak
Maintenance
Yard: Holgate
Street will be
reduced or
closed

1994 1995 1996 1997 1998 1999 2000 2001 2002 2003 2004 2005



30-Day Review: Option #1 Under Consideration

South Royal
Brougham Way and
South Atlantic
Street couplet from
I-90 with reduced
footprint





30-Day Review: Option #2 Under Consideration

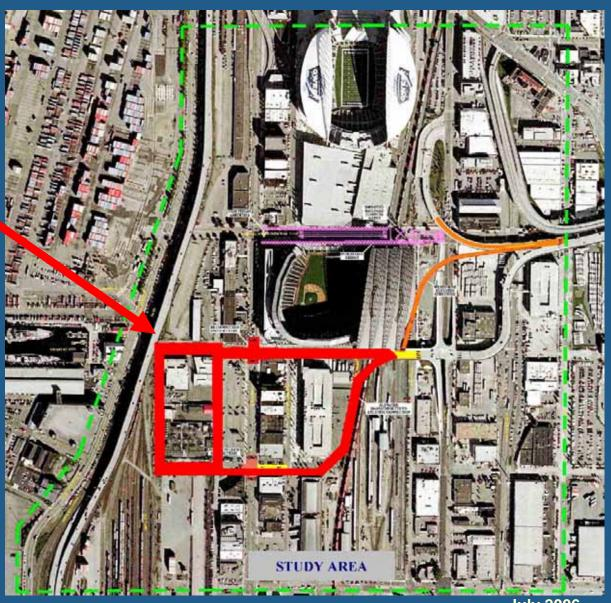
South Royal
Brougham Way and
South Atlantic Street
couplet from Fourth
Avenue ramp with
reduced footprint





30-Day Review: Option #3 Under Consideration

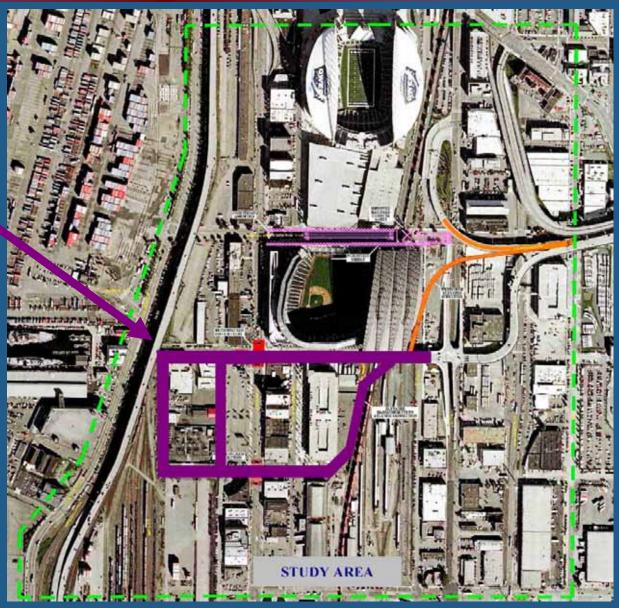
South Atlantic
Street and South
Massachusetts
Street couplet with
direct truck access
to North SIG Yard





30-Day Review: Option #4 Under Consideration

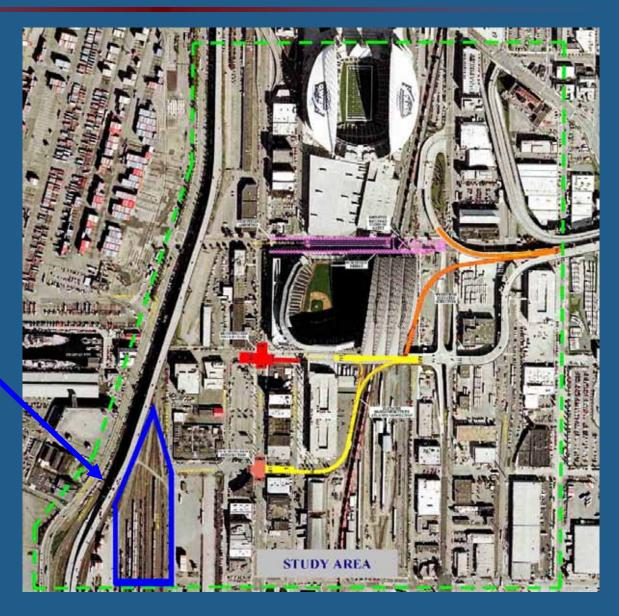
South Atlantic
Street and South
Massachusetts
Street couplet as
two-way operation
and with direct
truck access to
North SIG Yard





30-Day Review: Concept Under Consideration

Concept for any option:
SIG Yard access and circulation modifications





30-Day Review: Update Original Phase 2 Design

