

#### **Regional Corridor Conditions**

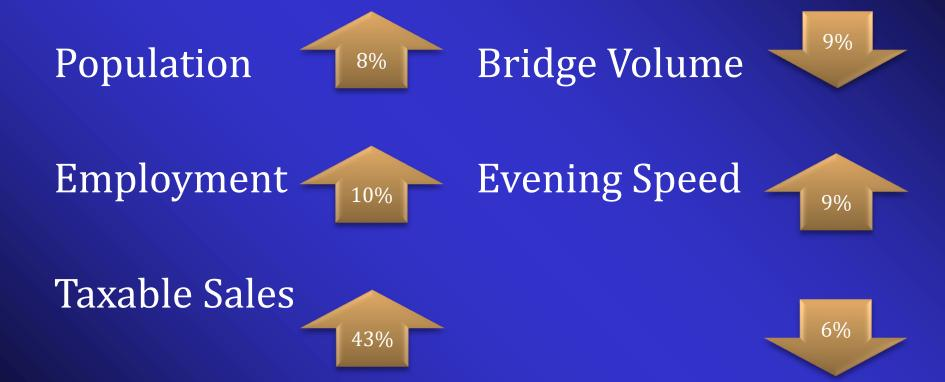
Data and perspective for the interstate corridors

#### **Presented by:**

Matt Ransom, Executive Director SW Washington Regional Transportation Council June 21, 2017



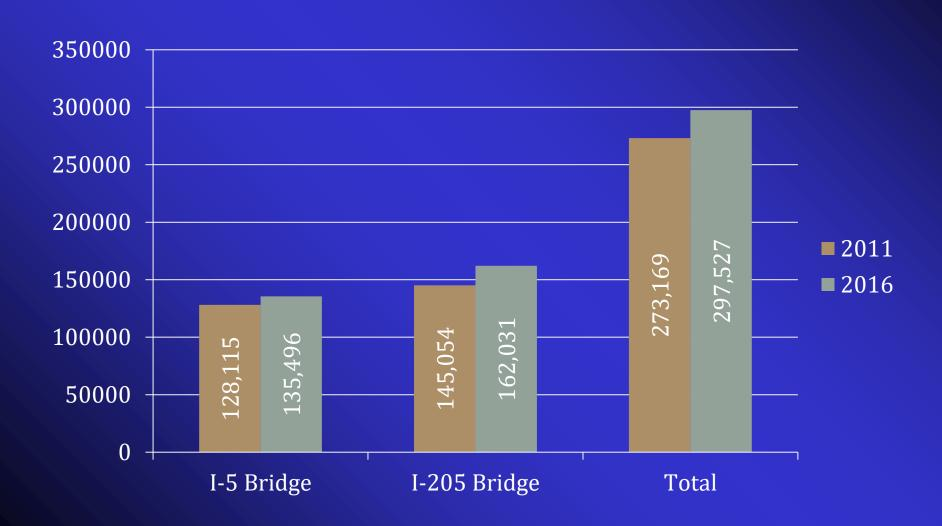
# Regional Summary: 2011 vs 2016



**Bridge C-TRAN** 



### Columbia River Crossings



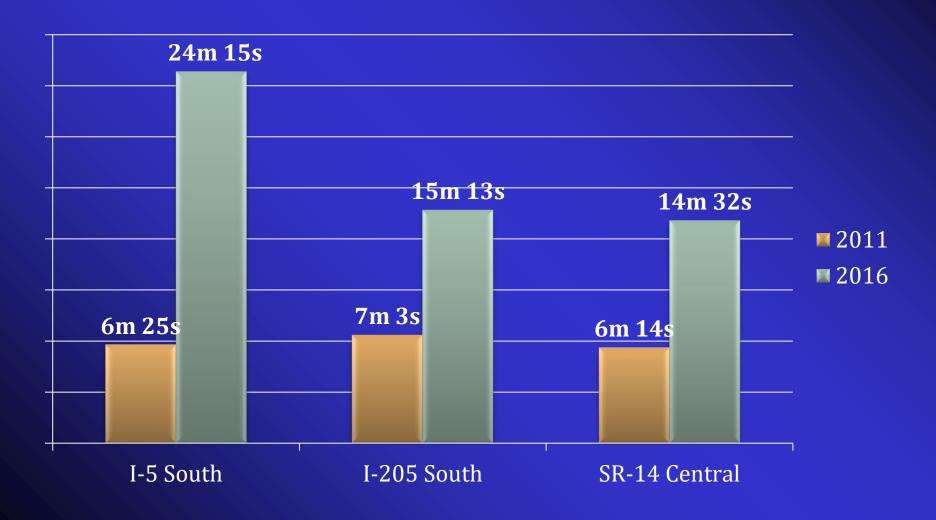


## Bi-State AM Travel Speeds



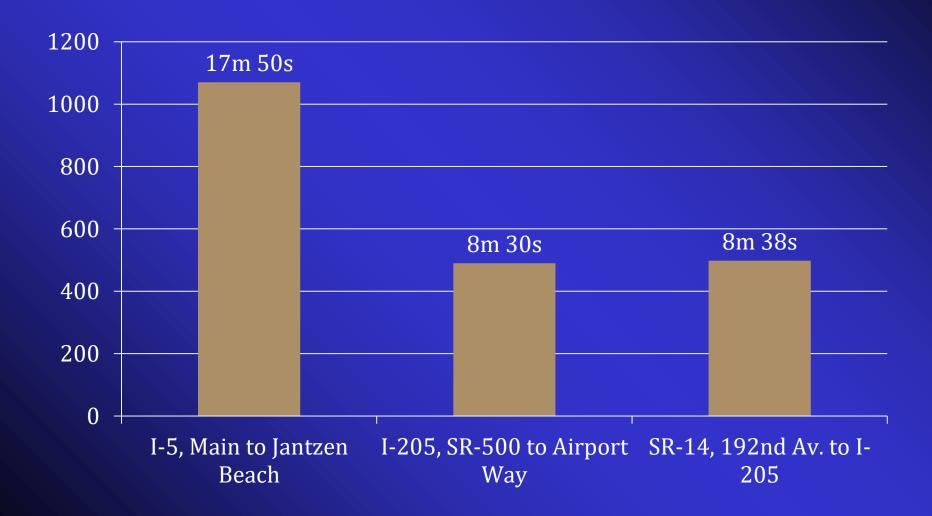


#### Bi-State AM Travel Time



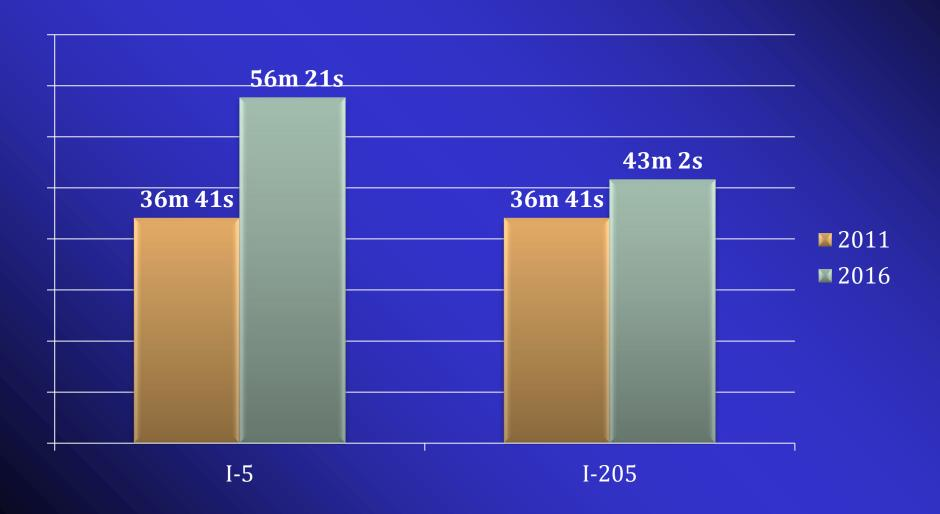


#### Travel Time Increase 2011 vs 2016



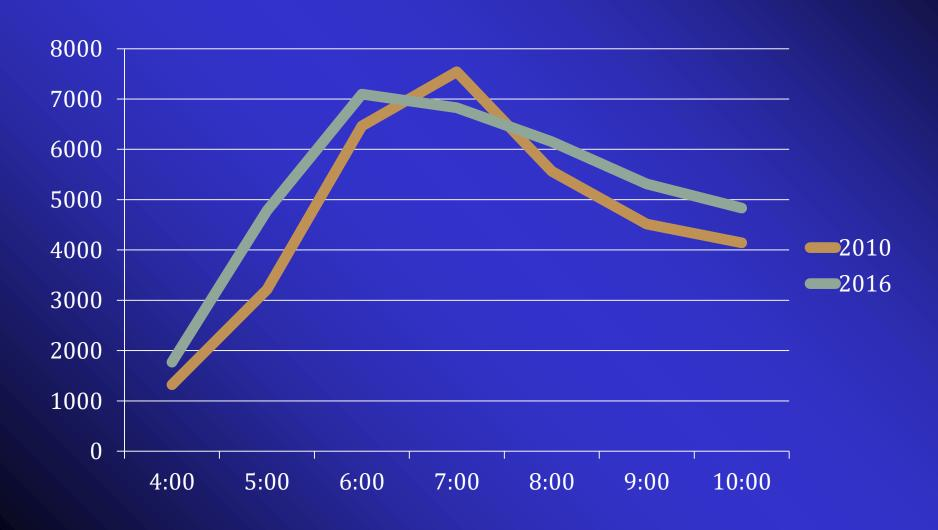


### **Bi-State AM Transit Travel Time**





### Peak Spreading: I-205 Bridge AM





### **Key Regional Strategies**

- Transportation System Management and Operations (TSMO)
- Capacity at Select Locations
- ♦ I-5 Bridge Replacement
- Near Term: Freeway Operations Study
- Local Strategies: Determine by Local Agencies