The County Road System

Joint Transportation Committee December 17, 2019



Washington State Association of County Engineers (WSACE) Eric Pierson, P.E., Chelan County Engineer & WSACE President Paul Randall-Grutter, P.E., Skagit County Engineer & WSACE Past President Jane Wall, WSACE Managing Director



Washington State Association of County Engineers (WSACE)

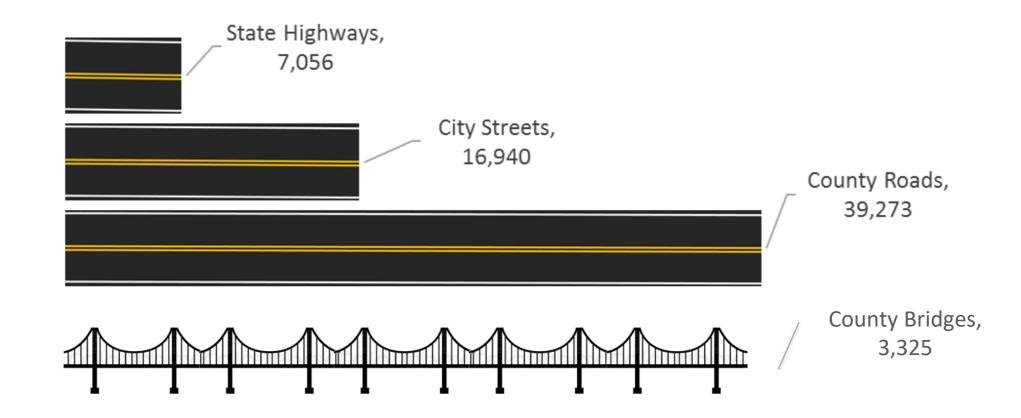
- Founded in 1906
- Board of Directors
- Full membership of Washington's 39 counties
- The mission of the Washington State Association of County Engineers, as an affiliate member of the Washington State Association of Counties (WSAC), is to enhance leadership effectiveness by providing more opportunities for professional development, building professional relationships, and advocating stewardship of the environment and infrastructure with which we have been entrusted, for the benefit of present and future generations.

ANUON RO MOITAISON




Statewide Road System Centerline miles

County's own close to 50% of Washington's road system and 45% of bridges statewide





County Road Fund Revenue Sources



Source: CRAB 2018 Annual Report



County Road Property Tax

- Levy up to \$2.25 per \$1,000 A.V.
- Limited by 1% annual growth (plus new construction)
- May be increased with voter approval (lid lift)
- May exceed \$2.25 (within 1% limit) if total county levy and road levy does not exceed \$4.05
- Under certain rules and regulations counties may divert and shift road funds
 - Counties are now forced to move over \$60 million, or 11.5% of the 2019 road levy
 - Diversions pay for critical law enforcement services



County Road Fund Revenue Sources



Source: CRAB 2018 Annual Report

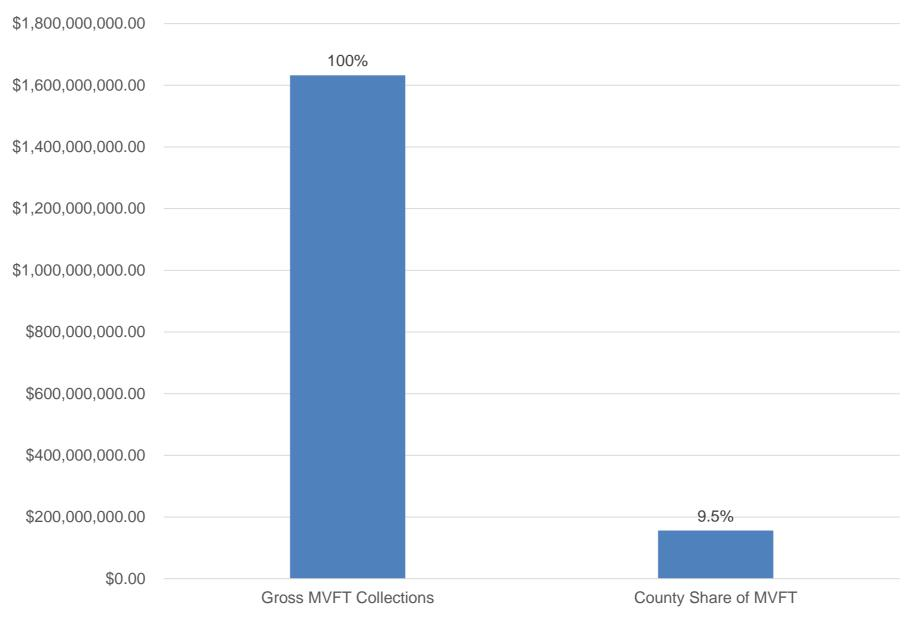


State Shared Transportation Revenue

- Motor Vehicle Fuel Tax (MVFT) Share
 - *4.423 cents per gallon distributed through "10-30-30-30" formula
 - *0.50 cents added to regular distribution with adoption of 9.5 cent Transportation Partnership Act in 2005
 - *0.45 cents for <u>County Arterial Preservation Program</u> (CAPP) (~\$38 million/biennium)
 - *0.58 cents for Rural Arterial Program (RAP) (~\$45.7 million/biennium)
 - → Total is approximately 6 cents.



Gas Tax Distributions



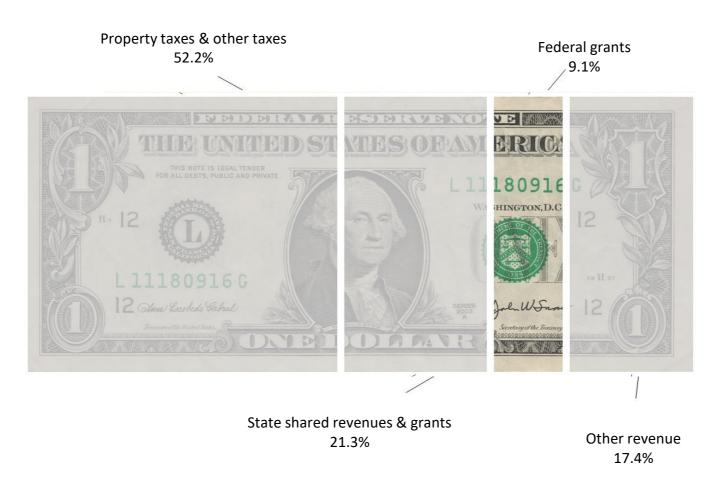


Other state transportation revenue sources

- \$1.5 million from Motor Vehicle Fund for CAPP in 2005
- \$5 million per year additional for CAPP in 2011-13, 2015-17 transportation budget
- \$12.6 million per year additional from Connecting Washington Program ongoing
- \$ 11.5 million per year from Transportation Improvement Board



County Road Fund Revenue Sources



Source: CRAB 2018 Annual Report



Federal Transportation Revenue

- Provides funding for cities, counties, transit, pedestrian, and other transportation needs;
- Funding allocated to counties primarily through regional prioritization processes:

Bridge Preservation Program (does not provide funding for short-span bridges 20 feet, or less, in length [~5,000]);

Congestion Mitigation Air Quality Program;

Surface Transportation Program (STP);

Funding allocated to counties through grant programs:

Highway Safety Improvement Program

Rail Crossing Program

National Freight Program

Transportation Alternatives Program

Recreational Trails Program

National Highway System Preservation Program



COUNTY	MOTOR VEHICLE FUEL TAX					TAXES				MISC			
	COUNTY	TID	DID	CARR	MVFT	PROP-	TIMBER	OTHER	TOTAL	FED	FED	OTLED	TOTAL
ADAMS	REGULAR 4,306	TIB 0	RAP 11	CAPP 734	TOTAL 5,051	1,745	EXCISE 0	TAXES 0	1,745	GRANTS 2,544	LANDS 1	361	9,70
ASOTIN	1,669	3,040	276	129	5,114	1,093	5	3	1,101	1,038	- 6	143	7,40
BENTON	3,374	0	140	377	3,892	5,778	0	146	5,924	88	0	1,209	11,11
CHELAN	2,421	248	2,205	304	5,179	7,602	26	48	7,676	1,259	94	404	14,61
CLALLAM	2,129	0	1,035	171	3,335	7,176	351	25	7,552	1,116	55	3,305	15,36
CLARK	7,329	3,161	113	579	11,181	34,068	135	24	34,227	3,958	5	20,595	69,96
COLUMBIA	1,513	0	994	180	2,687	1,401	0	3	1,404	487	17	145	4,74
		0			2,853	2000	787		- 157510	22.3	0	1,209	15,38
COWLITZ	2,455		117	281 381	5,358	9,536		104	10,427	1,001	0	1,169	13,45
DOUGLAS FERRY	3,687	1,143			5555555	5,885	63	43	863	11 (1030)	50000	100000	5,41
	1,823	0	1,291	374	3,489	100,000	-	-	10/00/00	737	148	178	
FRANKLIN	2,976	0	31	435	3,442	2,678	0	33	2,711	1,579	141	481	8,35
GARFIELD	1,325	0	15	199	1,539	810	0	4	814	0	1,682	103	4,13
GRANT	6,640	0	1,780	1,059	9,479	9,238	0	215	9,453	3,717	475	20	23,14
GRAYS HARBOR	2,544	0	71	330	2,945	5,808	1,015	62	6,885	3,000	21	5,583	18,43
ISLAND	2,375	0	109	273	2,758	8,727	0	4	8,731	1,100	0	6,404	18,99
JEFFERSON	1,470	0	730	166	2.366	3,631	225	12	3,868	1,475	76	1,480	9,26
KING	13,422	0	689	598	14,709	87,591	177	46	87,814	4,750	83	41,534	148,89
KITSAP	5,363	1,280	1,314	395	8,352	24,839	55	50	24,944	4,691	0	5,025	43,01
KITTITAS	2,081	0	96	1,021	3,198	4,046	1	12	4,059	1,220	0	1,188	9,66
KLICKITAT	2,785	0	639	464	3,888	4,459	342	38	4,839	3,304	66	1,953	14,05
LEWIS	3,424	0	517	364	4,306	11,662	1,254	13	12,929	4,380	161	2,835	24,59
LINCOLN	4,480	0	62	571	5,114	2,047	0	10	2,057	2,391	7	384	9,96
MASON	2,368	0	803	339	3,509	8,151	0	0	8,151	1,904	18	1,181	14,76
OKANOGAN	3,489	0	860	531	4,880	3,724	34	16	3,774	0	1,894	195	10,74
PACIFIC	1,437	0	941	423	2,802	3,175	347	14	3,536	873	0	508	7,71
PEND OREILLE	1,714	0	28	263	2,005	1,820	147	5	1,972	123	75	292	4,46
PIERCE	10,773	541	1,436	900	13,650	55,516	207	7,147	62,870	5,807	30	15,798	98,15
SAN JUAN	891	0	126	110	1,128	3,949	1	6	3,956	870	0	4,401	10,35
SKAGIT	3,535	0	0	453	3,988	13,334	439	71	13,844	6,936	37	4,290	29,09
SKAMANIA	866	0	0	1,315	2,181	1,766	235	11	2,012	464	2	192	4,88
SNOHOMISH	9,655	605	671	643	11,574	62,071	274	654	62,999	10,456	0	20,137	105,16
SPOKANE	9,219	862	978	939	11,998	22,712	69	16	22,797	3,500	9	4,001	42,30
STEVENS	3,851	0	30	595	4,475	5,346	0	0	5,346	393	15	828	11,06
THURSTON	5,382	48	22	439	5,891	19,050	253	27	19,330	2,591	0	5,125	32,93
WAHKIAKUM	890	0	38	273	1,200	123	40	0	163	235	1	730	2,32
WALLA WALLA	3,051	0	21	527	3,599	5,395	6	86	5,487	143	-1	882	10,11
WHATCOM	4,279	0	0	665	4,944	18,833	165	37	19,035	669	79	2,439	27,16
WHITMAN	4,375	0	841	531	5,747	2,436	0	39	2,475	550	0	344	9,11
YAKIMA	6,771	572	204	933	8,479	12,336	4	45	12,385	5,715	117	2,814	29,51
TOTALS	152,137	11,500	19,384	19,265	202,286	480,356	6,657	9,070	496,083	85,935	5,316	159,865	949,48

Preservation & Maintenance Projects Chip seal







Preservation & Maintenance Projects Snow plowing






Preservation & Maintenance Projects Bridge Maintenance






Fish passage & culvert replacement projects







Preservation & Maintenance Projects Gravel Roads





Grading

Pothole repair

Crack sealing

Roadway patching

Rebuilding shoulders

Ditching

Culvert maintenance

Stormwater facilities maintenance

Bridge inspection

Bridge repair

Sign maintenance

Guardrail repair

Traffic markings

Snow and Ice

Street cleaning

Brush control

Ferries

Litter control

Slope repair

Emergency repair

NPDES inspections and maintenance

Sidewalks

Street lighting

Traffic control devices

Development review

Engineering support for minor activities

Customer inquiries and support

Permitting compliance

Surveying

Monument preservation


Admin and reporting

Roadway preservation-Chip Sealing, paving

Grant Match dollars



West Cashmere Bridge Replacement Project







West Cashmere Bridge Replacement Project

PROJECT TOTAL	\$23,500,000					
AWARDED						
BRAC (Bridge Replacement Advisory Committee)	\$12,000,000					
MPO (Metropolitan Planning Organization) (STBGP) (Statewide Transp. Block Grant Program)	\$ 2,600,000					
Legislative Discretionary (WSDOT)	\$ 2,000,000					
RAP (Rural Arterial Program)	\$ 2,500,000					
Private (Crunch Pak)	\$ 150,000					
FMSIB (Freight Mobility Strategic Investment Board)	\$ 3,000,000					
Local Match	\$ 1,250,000					



West Cashmere Bridge Replacement Project

- New Structure Length 952 feet
- Total Main Bridge Span 732 feet
- Bridge Ramps Down to a Roundabout
- Bridge Maintains the Only Overhead Crossing of the RR in and around Cashmere



Burlington Northern Overpass Bridge Replacement Project









Burlington Northern Overpass Bridge Replacement Project

\$1,402,406
\$34,117
\$12,109,806
\$1,821,701
\$15,368,030
\$12,000,000
\$2,000,000
\$2,000,000
\$500,000
\$900,000
\$17,400,000



Burlington Northern Overpass Bridge Replacement Project

- New Structure Length 1,194 feet
- Total Main Bridge Span 398 feet
- Wider: safer for bicycles and pedestrians
- Bridge allows for second track for RxR



Impacts of declining revenues

- Limited grant opportunities for county roads;
- Reduced service;
- Limited capacity for new legislative and permit requirements;
- Missed grant opportunities due to lack of matching funds;
- Deferred maintenance can result in costs 8x what it would cost in preservation dollars;
- Over 600 deficient bridges in the county system;
- 3,200+ fish blocking culverts in state injunction case area \$5 billion and climbing



The State of County Roads Opportunities

- Surface Transportation federal fund exchange program;
- Local revenue authority;
- Fish passage banking;
- Phasing out studded tires;
- Providing adequate funding for new responsibilities.



Questions?

