

North Spokane Corridor and SB 5853 Implementation Joint Transportation Committee

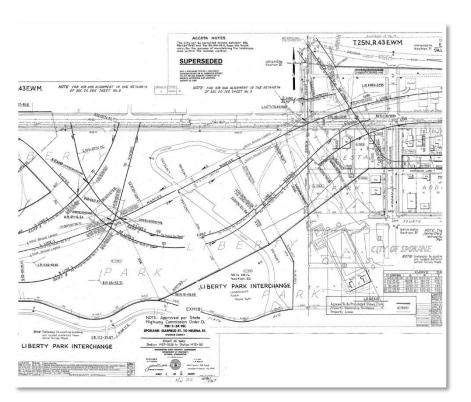
Michael Gribner, P.E. Regional Administrator

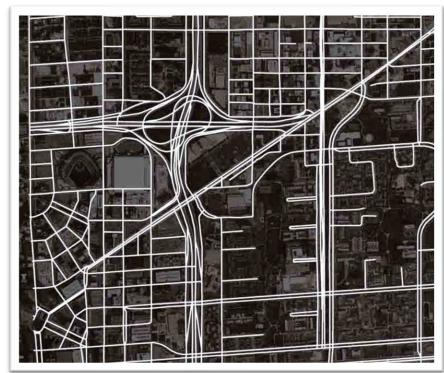
Charlene Kay, P.E., MURP, MPA
Region Planning and Strategic Community Partnerships Director
June 21, 2022

Roger Millar, Secretary of Transportation

Amy Scarton, Deputy Secretary of Transportation

WSDOT Liberty Park Interchange Right-of-way Plans 1966













THEN AND NOW

Liberty Park gave way to I-90



Jan. 14, 1940: This photo was taken at Spokane's Liberty Park, where the ice was unusually smooth in the winter. Children would skate in the winter and wade in the summer. The park was developed on donated land and was one of the city's oldest.

Were interests highway for the control was from the control was through downtown. According to the control was through downtown. Another would have it med down figurate Falls Rouleward, above Paccella Valley and Control was the control value of the control was the contr

summer and skated in the winter.


Over the years, kids often needed reacting from ley water or quickmed-like reacting from ley water or quickmed-like years and the property of the property o



Present day: Interstate 90 runs through a ravine, past a rocky hillside that made up most of Liberty Park, one of Spokane's prettiest from 897 to 1986. The weedy ravine bottom was once a natural pond, a popular play spot for neighborhood kids.











Hawthorne Completed CoST **Project Limits** Seattle Spokane WASHINGTON Future CoST-**Creating and Sustaining** Cleveland Meaningful, Inclusive, and **Transparent** Mission **Community Engagement**

North Spokane Corridor





Leveraging Transportation Investments

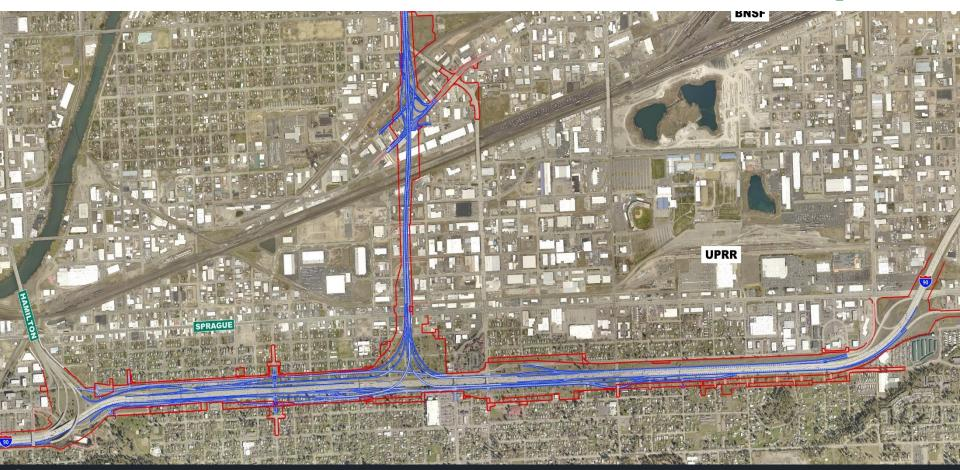
- Multimodal connectivity
- Placemaking
- Placekeeping restorative infill development



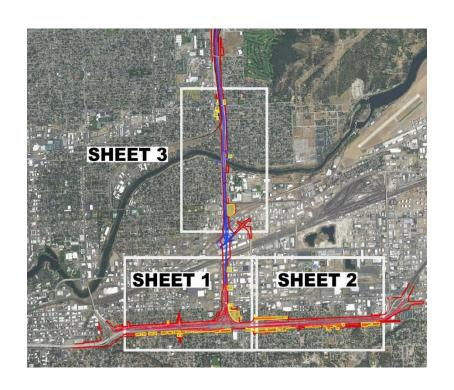
1997 - North Spokane Corridor Footprint

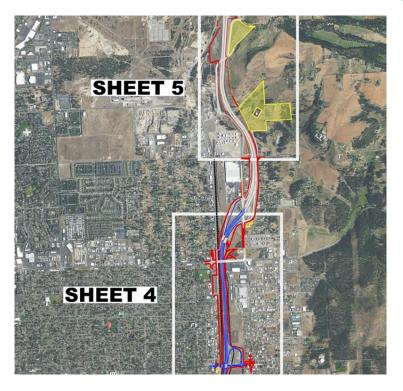


2022 - Practical Solutions Yields Reduced Footprint

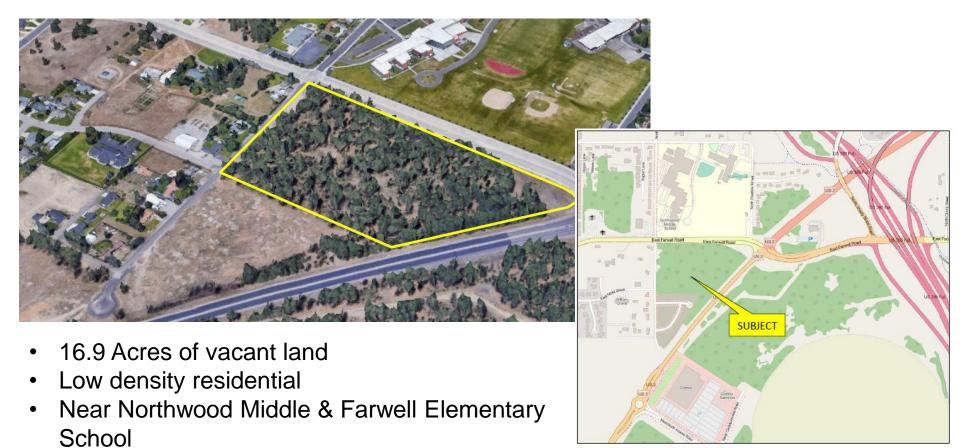


Practical Design Yields Infill Opportunity






North NSC - Available Public Land



Hillyard NSC - Available Public Land

Tomorrow: A Great Place





Spokane River NSC - Available Public Land





- 0.33 acres of vacant land
- Residential
- Near Spokane River and Spokane Community College







Reconnecting East Central (crossing I-90)











Next steps...

- Coordinating with others to collaboratively define a "placekeeping" process with communities.
- Available land near I-90 still undetermined as the design for the North Spokane Corridor is not finalized
- We are close... opportunities to be collaboratively determined

Questions?

For additional information, please contact:

Mike Gribner, Regional Administrator GribneM@wsdot.wa.gov

Charlene Kay
Region Planning and Strategic
Community Partnerships Director
KayC@wsdot.wa.gov







NSC Story Map Website

www.NSCPlace.com

