# **Local/Regional Jurisdictions**

# **Overview and Table of Contents**

This section summarizes the responsibilities of local jurisdictions and regional organizations in planning, constructing, operating, and managing transportation systems within the state.

Local/Regional Jurisdictions	339
Cities	340
Counties	342
County Ferry District	344
Local Improvement Districts/Road Improvement Districts	
Metropolitan Planning Organizations	346
Ports	
Public Transit Systems	352
Regional Transit Authority ("Sound Transit")	
Regional Transportation Investment District (RTID)	359
Regional Transportation Planning Organizations	361
Regional Transportation Planning Organizations	363
Transportation Benefit Districts (TBD)	364
City Transportation Authority (Monorail Transportation)	365

JURISDICTION: Cities

RCW: Title 35, including Chapters 35.72–35.79

### BACKGROUND

• Cities and towns are responsible for 18,671 miles of streets and approximately 740 bridges in the 281 incorporated municipalities of the state.

• Currently about 79% of cities' transportation funding is generated from local revenue sources, 13% from state revenues, and 8% from federal sources.

# **PROGRAM**

- Maintenance, construction, and management of city streets and bridges.
- Cities also have various responsibilities for city streets that are part of the state highway system (Chapter 47.24 RCW). For example, cities must (1) provide street illumination, except on limited access facilities, (2) clean the streets, including storm sewer inlets and catch basins, (3) regulate and enforce traffic and parking restrictions on the streets, and (4) install and maintain traffic control signals/devices on the streets, if in cities with a population greater than 25,000.
- Six-year comprehensive transportation programs must be adopted before July 1 of each year and submitted to the Washington State Department of Transportation within 30 days of adoption (per RCW 35.77.010). The purpose of the program is to assure that each city has an advanced plan looking to the future as a guide in carrying out a coordinated transportation program.

### **FUNDING**

- 2.96 cents per gallon of the state motor vehicle fuel tax
  - Referred to as the statutory or normal distribution to cities
  - Distributed to cities on a per capita basis
- Grants or loans from the Transportation Improvement Board, Freight Mobility Strategic Investment Board (FMSIB), Public Works Board, Community Economic Revitalization Board, and several programs administered by WSDOT including Safe Routes to Schools and Pedestrian/Bicycle Safety.
- Federal-aid programs (MAP-21)
  - National Highway Performance Program
  - Surface Transportation Program
    - o Distribution by Population
    - o Bridge Program (off the federal aid system)
    - Statewide
  - Highway Safety Improvement Program
  - Congestion Mitigation and Air Quality
  - Transportation Alternatives
- General-purpose local revenue sources, including local retail sales and use taxes, real and personal property taxes, local real estate excise taxes, other licenses, impact fees, and other fees and taxes.
- Transportation local option taxes
  - Commercial parking tax
  - Border area motor vehicle fuel tax (for cities along the Canadian border)
  - Portion of countywide local option motor vehicle fuel tax
  - Business & occupation tax, residential excise tax, and sales & use tax (limited to public transportation system purposes)
  - Transportation Benefit District local option taxes



# JURISDICTION: Counties

<u>RCW</u> Title 36, including Chapters 36.75-36.87

# **BACKGROUND**

- County Road Administration Board (CRAB) sets administrative standards and provides oversight for the county road departments of each of the 39 counties.
- Counties are responsible for managing 39,232 centerline miles of roads and just over 3,300 bridges in the unincorporated areas across the state.
- Currently, about 67% of counties' transportation funding is generated from local revenue sources, 21% from state revenues, and 12% from federal sources.

### **PROGRAM**

- Maintenance, construction, management, and operation of county roads and bridges.
- Six-year comprehensive transportation programs, including plans for county road, trail, and ferry construction, must be adopted by each county prior to adoption of its annual budget and be submitted to the Washington State Department of Transportation and CRAB within 30 days of adoption (per RCW 36.81.121). Annual programs must be adopted prior to adoption of annual road budget. The purpose of the program is to assure that each city has an advanced plan looking to the future as a guide in carrying out a coordinated transportation program.

# **FUNDING**

- 4.92 cents per gallon of state motor fuel tax
  - Referred to as statutory or normal county distribution
  - Distributed to counties using formula based upon mileage, needs, resources, and population
- Grants and distributions from County Road Administration Board (CRAB)
  - County Arterial Preservation Program
    - o 0.45 cents per gallon of state motor vehicle fuel tax
    - o Distributed to counties according to percentage of arterial lane miles
  - Rural Arterial Program
    - o 0.58 cents per gallon of state motor vehicle fuel tax
    - o Regional distribution based on rural land area and mileage of paved county rural arterials and collectors. Within each region, distribution is competitive based on statutory criteria.
- Grants from the Transportation Improvement Board and the Freight Mobility Strategic Investment Board.
- Federal-aid programs (MAP-21)
  - National Highway Performance Program
  - Surface Transportation Program
    - Distribution by Population
    - o Bridge Program (off the federal aid system)
    - Statewide
  - Highway Safety Improvement Program
  - Congestion Mitigation and Air Quality
  - Transportation Alternatives
- County road levy (property tax, maximum \$2.25/\$1,000)

- Transportation local option taxes
  - Countywide motor vehicle fuel tax (10% of state fuel tax)
  - Commercial parking tax
  - Local option taxes for high occupancy vehicle (HOV) lanes
    - o MVET or employer tax
    - o Eligible counties are King, Pierce, and Snohomish

(For information on Local Option Taxes, see the *Local Taxes section* on page 113.)

# ON THE WEB

For more information on local jurisdictions, see the Municipal Research and Services Center of Washington at <a href="https://www.mrsc.org">www.mrsc.org</a>.

JURISDICTION: County Ferry District

RCWs <u>36.54.110</u> and sections following

### **BACKGROUND**

- Established by county legislative authority
- County legislative authority, acting independently, is ex-officio governing body
- Certain counties, in which a county ferry district has been established, are allowed to assume the functions of a county ferry district.
- District can be county-wide or a portion of a county
- Authority to operate passenger-only ferry service
- On April 30, 2007, the Metropolitan King County Council created the King County Ferry District to expand
  transportation options for county residents by enabling potential operation of passenger-only ferry service to
  various parts of the county. Currently, the District provides service between downtown Seattle and both
  Vashon Island and West Seattle.

# **FUNDING**

- Annual ad valorem property tax levies of up to 75 cents per \$1,000 of assessed valuation (councilmanic) (RCW 36.54.130). The levy limit in King County is up to 7.5 cents per \$1,000 of assessed valuation.
- Voter-approved annual excess property tax levies (<u>RCW 36.54.140</u>).

# OTHER RELEVANT STATUTES

Any county may operate ferries under the direction and control of the Board of County Commissioners (<u>RCW</u> <u>36.54.010</u>). Such service may include auto-carrying capacity and may be funded from general county revenues. Currently Pierce, Skagit, Wahkiakum and Whatcom Counties operate ferries under this general authority.

A Public Transportation Benefit Area (PTBA) having a boundary on the Puget Sound may operate passenger-only ferries (RCW 36.57A.200). Currently, Kitsap Transit offers foot ferry service under this authority.

Port Districts may operate passenger vessels (<u>RCW 53.08.295</u>). The Port of Kingston ran SoundRunner service up until September 2012.

# <u>JURISDICTION:</u> Local Improvement Districts/Road Improvement Districts

RCW: Chapter 35.43 and chapters following (LID), Chapter 36.88 (RID)

# BACKGROUND

#### LIDs:

- A special purpose financing mechanism that may be created by local governments to fund improvements in specific areas which are smaller than the unit of government.
- Local improvements must directly benefit nearby property owners (e.g., water main, sewers, or streets).
- Local governments that can create LIDs include cities, counties, port districts, water districts, transportation benefit district, and others.
- LIDs can be initiated by petition of property owners in an area or by resolution of local governments.
- Voter approval is not required for LID formation, but may be challenged by property owners.

# RIDs:

- A Road Improvement District (RID) is similar to a LID, except that it funds county road improvements in unincorporated areas.
- RIDs can be initiated by county resolution or by petition of affected property owners.

# **FUNDING**

• Special assessments - property owners who benefit from improvements are assessed at proportionate levels to pay for the improvements.

<u>JURISDICTION:</u> Metropolitan Planning Organizations

REQUIRED BY: 23 USC Section 134 & 23 CFR parts 420 and 450

# **BACKGROUND**

• Federal law requires Metropolitan Planning Organizations (MPOs) in urban areas of at least 50,000 people. MPOs must promote the safe and efficient management, operation, and development of surface transportation systems to serve mobility and freight needs and to foster economic growth and development, while minimizing fuel-consumption and air pollution.

- In areas with greater than 200,000 people, MPOs are designated Transportation Management Areas (TMAs), which have expanded responsibilities. The Federal Highways Administration (FHWA) and Federal Transit Authority (FTA) certify that TMAs follow federal planning requirements every four years.
- In urbanized areas, MPOs and RTPOs are integrated in the same organization. The exception is Lewis-Clark Valley MPO because it is a bi-state organization.
- MPOs are designated by local governments and the governor to perform basic transportation planning functions. These functions include but are not limited to: development of a long-range multimodal transportation plan, preparation of a transportation improvement program, data collection and analysis, and general coordination within the metropolitan area.
- Planning efforts are federally funded and follow federal planning requirements. WSDOT certifies that each MPO follows federal planning requirements, as required by federal law. Acceptance of these funds requires a local match. It also requires compliance with:
  - Title VI of the Civil Rights Act of 1964;
  - The Americans with Disabilities Act;
  - Presidential Executive Order on environmental justice;
  - Presidential Executive Order on access to services for persons with limited English proficiency;
  - Federal Transit Administration circulars; and
  - Other federal laws, regulations, and guidance.
- There are twelve MPOs in Washington:
  - Benton-Franklin Council of Governments (BFCG) TMA
  - Cowlitz-Wahkiakum Council of Governments (CWCOG)
  - Lewis-Clark Valley Metropolitan Planning Organization (LCVMPO)
  - Puget Sound Regional Council (PSRC) TMA
  - Skagit Metropolitan Planning Organization (SMPO)
  - Southwest Washington Regional Transportation Council (RTC) TMA
  - Spokane Regional Transportation Council (SRTC) TMA
  - Thurston Regional Planning Council (TRPC)
  - Walla Walla Valley Metropolitan Planning Organization (WWVMPO)
  - Wenatchee Valley Transportation Council (WVTC)
  - Whatcom Council of Governments (WCOG)
  - Yakima Valley Conference of Governments (YVCOG)

• Under federal law, the membership of an MPO is composed of local elected officials, officials of public agencies that administer major modes of transportation in the metropolitan area, and appropriate state officials (which may include state legislators).

# PROGRAM

# MPOs are required to:

- Carry out a continuing, coordinated, and comprehensive (3C) transportation planning process.
- Prepare a financially constrained Metropolitan Transportation Plan (MTP) covering at least a 20 year time period to serve as the basis for the selection of projects in the Transportation Improvement Program (TIP).
- Develop a four-year TIP including a prioritized list of projects and demonstration of financial constraint for the program. The TIP must be updated at least every four years, but MPOs in Washington update their TIPs every one or two years to remain consistent with the update of the Statewide Transportation Improvement Program (STIP).
- Work with regional clean air authorities to develop transportation control measures for the air quality
   State Implementation Plan (SIP) if national air quality standards have not been met in the MPO area.

# MPOs designated as TMAs are additionally required to:

- Develop a system for monitoring and managing congestion in their metropolitan area.
- Select projects for federal Surface Transportation Program (STP) and Congestion Mitigation/Air Quality (CMAQ) program funding.

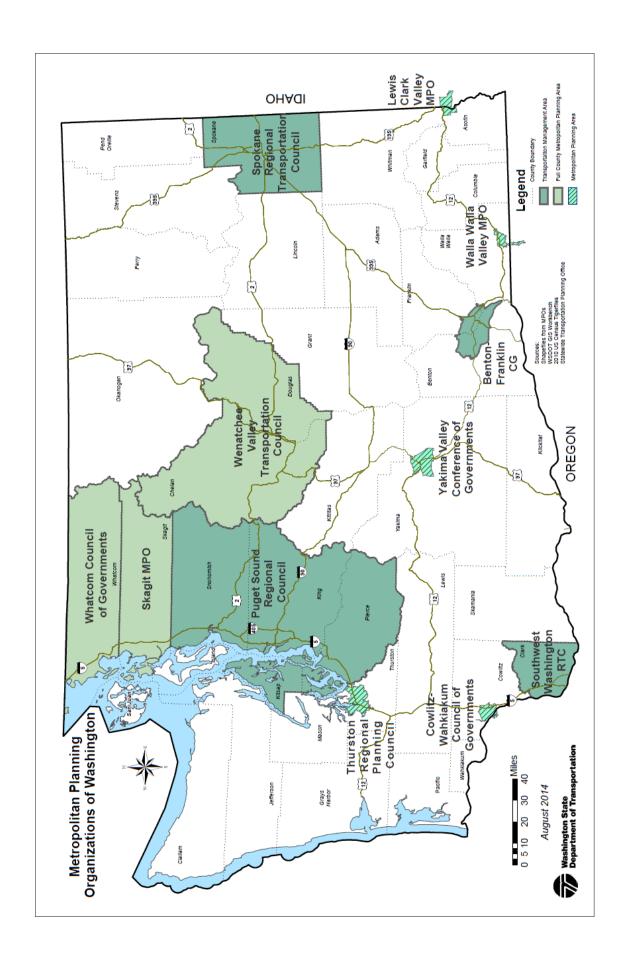
# **FUNDING**

In Federal Fiscal Years (FFY) 2013 Washington State received a combined \$9.3 million from the FHWA and the FTA to complete planning activities as described in federally-required work programs. This funding is allocated to WSDOT who then reimburses MPOs for allowable expenses. In FFY 2014, Washington received a combined \$9.3 million.

Certain federal funds are sub-allocated by WSDOT directly to MPOs and RTPOs for project selection at the local and regional level. The programs include Surface Transportation Program (STP), Congestion Mitigation and Air Quality (CMAQ), and the Transportation Alternatives Program (TAP). Most federal funds require a non-federal match.

### ON THE WEB

WSDOT webpage: What is an MPO? MPO/RTPO Directory



<u>JURISDICTION:</u> Ports

RCW: <u>Title 53 RCW</u>

# BACKGROUND

- Port districts are one of the oldest types of special purpose districts in Washington State, originally authorized by legislation in 1911.
- Until 1953, port districts could only be formed in maritime areas and programs focused on harbor improvements and associated rail and terminal facilities. Currently, port districts possess the broadest array of powers of any special purpose district.
- Ports are municipal corporations of the state and are classified as "special purpose districts" (organized to provide one or a small number of specific services)
- Can be smaller than a city or town, or as large as an entire county
- 75 public port districts in 33 of 39 counties
- 22 of the 75 districts located in two counties (12 Kitsap County and 10 Grant County)
- In 2013, \$81.6 million in total commodity exports and \$49.9 million in total commodity imports moved through Washington State ports. In 2013, 5.2 percent of total U.S. exports and 2.2 percent of total U.S. imports transited through Washington's gateways. For more information, see <a href="US Census Bureau">US Census Bureau</a>, International Trade Data by State.

### **GOVERNANCE**

- Port districts are governed by boards of elected commissioners. Generally three-member boards, district voters may approve a ballot proposition expanding membership to five commissioners.
- A port district may be formed with simple majority approval of voters residing within the proposed district's boundaries.
- A proposition to form a port district may be placed on the ballot by either the board of county commissioners or county voters' petition.

## **PROGRAM**

- Transportation facilities and services: marine shipping, airports, rail facilities, ferries, marinas, fishing terminal development, roads, toll facilities.
- Commercial facilities and services: general industrial, general commercial, economic development activities including tourism promotion, trade centers, and community renewal.
- Utilities and other services: pollution control, sewer and water, heating systems, telecommunications, watershed management, salvage and disposal of abandoned vessels, parks and recreation facilities, pilotage, police and fire protection.

# **FUNDING**

- User fees, property lease and rental fees, property tax levies, interest income, federal grants and bond proceeds, bond proceeds (general obligation and revenue).
- Port districts have unique constitutional powers:
  - May expend public funds for industrial development or trade promotion that otherwise would violate prohibitions against lending of credit and gifting of public funds (Article VIII, section 7).
  - Port property tax levies are exempt from the one percent limitation (Article VII, section 2).

# OTHER RESOURCES

History of Ports on HistoryLink.org

Lundin, Steve. <u>The Closest Governments to the People: A Complete Reference Guide to Local Governments in Washington State</u>, Washington State University Press, 2007.

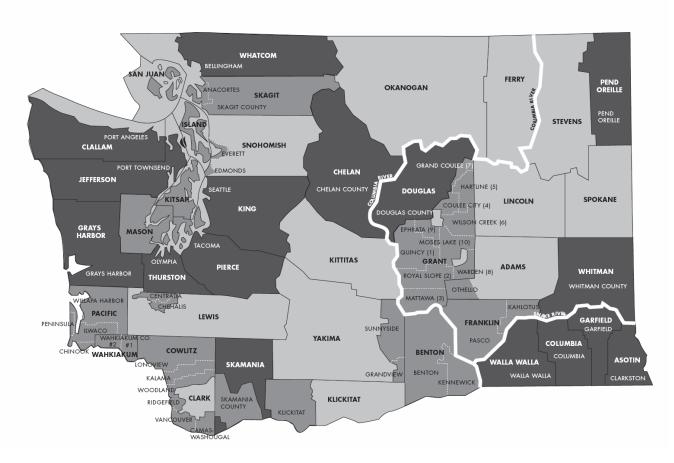
Washington Public Ports Association: <a href="http://washingtonports.org/washington-ports/about-our-ports/">http://washingtonports.org/washington-ports/about-our-ports/</a>

# DETAIL OF SAN JUAN, ISLAND, KITSAP AND MASON COUNTIES

# 

# WASHINGTON PUBLIC PORT DISTRICTS





JURISDICTION: Public Transit Systems

RCW: See below

### **BACKGROUND**

 Organized as locally controlled, special-purpose municipal governments to provide public transportation services.

- 31 operating transit systems, each using one of six different governance structures.
- Public Transportation Benefit Areas (PTBA) (<u>Chapter 36.57A RCW</u>)
  - 21 systems, including Okanogan PTBA which was approved in 2013, with a 0.4% sales tax taking effect on April 1, 2014
  - Established by public transportation improvement conference convened by the county legislative authority.
  - Governed by up to nine elected officials selected by the legislative bodies of the county and the component cities (multicounty, up to 15). Citizen members permitted in Thurston County. In Mason County, the elected officials include school board members, fire district members, and public hospital district members.
  - Additional authority for PTBA bordering Puget Sound to operate passenger-only ferry service, including additional tax sources. (See Local Taxes section, page 111).
- County-assumed Metropolitan Municipal Corporation (<u>Chapter 36.56 RCW</u>)
  - One system: King County Metro
  - Assumed the responsibilities of a metropolitan municipal corporation established per Chapter 35.58
     RCW
  - County must have population of at least 210,000
- Cities (<u>RCW 35.58.2721</u> and <u>Chapter 35.95A RCW</u> for city transportation authorities—monorail)
  - Five systems
  - Established by elected city officials
  - Cities: Yakima, Everett, Pullman, Selah and Union Gap
  - City Transportation Authority (monorail), cities with population over 300,000 (see page 345).
- County Transportation Authority (CTA) (Chapter 36.57 RCW)
  - Two systems: Columbia and Gravs Harbor Counties
  - Separate legal entities
  - Established by resolution of the county legislative body
  - Governing body is statutorily comprised of three county legislative members, three mayors, and a labor representative.
  - A county transportation authority may be created to offer services limited to persons with special needs (RCW 36.57.130): none established
- Unincorporated Transportation Benefit Areas (UTBA) (RCW 36.57.100 and following section)
  - Garfield County
  - Formed by county commission
  - Unincorporated areas only
- Regional Transit Authority (Chapter 81.112 RCW)
  - One created in Central Puget Sound in 1992, Sound Transit
  - Board consists of 18 members: 17 members are local elected officials and the 18<sup>th</sup> member is the State Secretary of Transportation; local elected officials include mayors, city council members, and county executives and council members from within the Sound Transit District.
  - Develop and operate a high capacity transportation system, which may include commuter/express bus, commuter rail, and light rail.

- High Capacity Transportation Corridor Area (<u>RCW 81.104.200</u> and following section)
  - Transit agency in a county with more than 400,000 people that adjoins a state boundary may establish one or more HCTCAs.
  - Governed by the establishing transit agency's governing body (ex officio and independently).
  - An HCTCA may establish finance and provide a high, capacity transportation system.

### **PROGRAM**

- Public transit agencies offer primarily fixed route services in a specified geographic area (i.e., area of
  governance). In rural areas, transit agencies often provide deviated fixed route services to meet the needs
  of individuals unable to get to a routed service.
- The Americans with Disabilities Act (ADA) requires public transportation agencies to provide accessible demand response transportation services complementary to the fixed route service for persons with functional disabilities
- About 27% of the state's population reside outside the service boundaries of a public transit agency. Community and brokered transportation providers are private, non-profit or government agencies which provide services to individuals with special needs and the general public in communities with limited or no transit service.

# **FUNDING**

# Public Transit Agency, Sources and Uses of Funding, 2013

Revenues by Source	\$ millions	percent
Local	1,909	83%
State	49	2%
Federal	329	14%
Total Rever	nues 2,287	
Expenditures		
Operating	1,245	54%
Local Capital Investment	569	25%
State Capital Investment	17	1%
Federal Capital Investment	250	11%
Other expenses	235	10%
Total Expendit	ures 2,316	

Local taxes are the single largest revenue source and are described in detail in the *Local Taxes section* on page 113.

Fares accounted for the second largest source of local revenues at \$296 million in 2013, including vanpool and general fare revenue. The average statewide farebox recovery rate in 2013 (percent of operating costs recovered through fares) for fixed route transit service in the state was 23.55%.

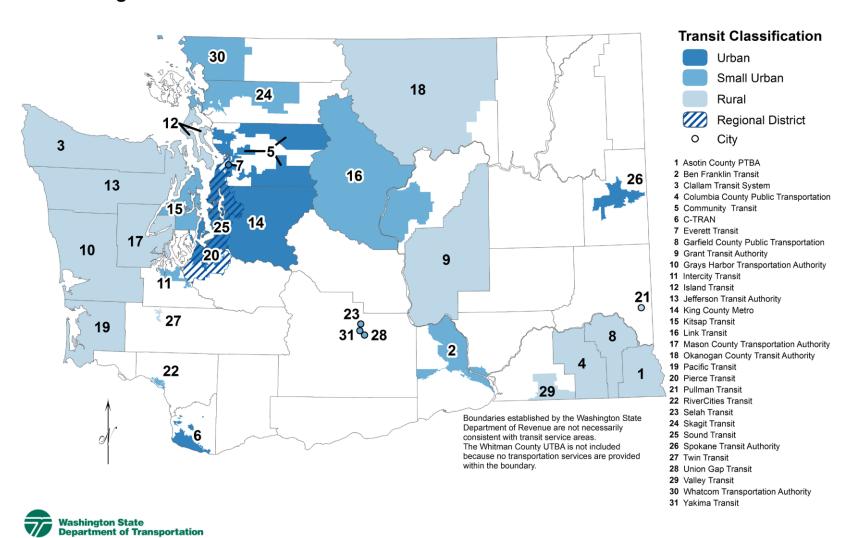
# ON THE WEB

WSDOT's <u>Public Transportation Division webpage</u> WSDOT's 2013 Summary of Public Transportation

# **Transit Agencies**

- 1) Asotin County Transit Public transportation benefit area (PTBA) serving Asotin County
- 2) Ben Franklin Transit PTBA serving Benton and Franklin Counties
- 3) Clallam Transit System Countywide PTBA serving Clallam County
- 4) Columbia County Public Transportation County Transportation Authority (CTA) serving Columbia County
- 5) Community Transit PTBA serving urban and rural areas of Snohomish County
- 6) RiverCities Transit (formerly CUBS) PTBA serving Kelso and Longview
- 7) C-TRAN PTBA serving urban communities and small cities of Clark County
- 8) Everett Transit System City operation
- 9) Garfield County Unincorporated county benefit area serving Garfield County
- 10) Grant Transit Authority Countywide PTBA serving Grant County
- 11) Grays Harbor Transportation Authority CTA serving entire county
- 12) Intercity Transit PTBA serving urban portions of Thurston County
- 13) Island Transit Countywide PTBA serving Island County
- 14) Jefferson Transit Authority Countywide PTBA serving Jefferson County
- 15) King County Metro Transit County transportation system serving King County
- 16) Kitsap Transit Countywide PTBA serving Kitsap County
- 17) Link Transit PTBA serving Chelan County and a portion of Douglas County
- 18) Mason County Transportation Authority Countywide PTBA serving Mason County
- 19) Pacific Transit System Countywide PTBA serving Pacific County
- 20) Pierce Transit PTBA serving Pierce County
- 21) Pullman Transit City operation
- 22) Selah Transit City operation
- 23) Skagit Transit PTBA serving Skagit County
- 24) Sound Transit Regional Transit Authority serving urban areas of King, Pierce, and Snohomish counties
- 25) Spokane Transit Authority PTBA serving Spokane County
- 26) Twin Transit PTBA serving Centralia and Chehalis
- 27) Union Gap Transit City operation
- 28) Valley Transit PTBA serving Walla Walla County
- 29) Whatcom Transportation Authority PTBA serving Whatcom County
- 30) Whitman County Unincorporated Transportation Benefit Authority serving unincorporated areas of Whitman County
- 31) Yakima Transit City operation
- 32) Okanogan County Transit Authority New PTBA in 2014.

# **Washington State's Public Transit Authorities**



# <u>JURISDICTION:</u> Regional Transit Authority ("Sound Transit")

RCW: Chapter 81.112 RCW

# **BACKGROUND**

- Separate legal entity.
- Formed by vote of county councils of two or more contiguous counties each having a population of 400,000 or more
  - Approved by King, Pierce, and Snohomish counties in 1993
- Currently authorized in King, Pierce, and Snohomish counties only and may include all or portions of counties
- Eighteen-member governing board composed of city and county elected officials appointed by county executives and confirmed by the county legislative authorities, with at least half serving on transit boards in member counties, and the Secretary of the Washington State Department of Transportation.

# **PROGRAM**

- To develop and operate a high capacity transportation system.
  - Intercity bus operations and facilities (Regional Express) contracted through Community Transit,
     King County Metro Transit, and Pierce Transit.
  - Light rail operations (Link Light Rail) in Tacoma and Seattle SeaTac
  - Commuter rail operations (Sounder) between Seattle and Lakewood and Everett contracted through BNSF, maintenance through Amtrak.

## **FUNDING**

- High capacity transit tax options (must be voter approved)
  - Sales and use tax up to 0.9%
  - Sales and use tax on retail car rentals up to 2.172%
  - Motor vehicle excise tax up to 0.8%
    - Revoked with the passage of I-776; however, the Washington Supreme Court ruled that the tax may continue to be imposed by Sound Transit at the rate of 0.3% to meet contractual obligations for bond indebtedness. The tax may no longer be imposed after debt service payments are completed.
  - Employer tax up to \$2/month/employee
  - Other revenue:
    - Farebox
    - o General obligation bonds
    - o Revenue bonds
    - Federal grants
    - Special assessments on property (Local Improvement District)

(For information on HCT Local Option Taxes, see the *Local Taxes section* on page 113.)

#### APPROVAL OF SOUND TRANSIT

- In November 1996, voters approved "Sound Move" including financing to construct and operate a regional transit system within the urban areas of King, Pierce, and Snohomish counties. The vote passed by 56.5%.
- Sound Move originally included 25 miles of light rail stretching from Northgate to SeaTac, 26 light rail stations, 81 miles of commuter rail, 14 commuter rail stations, and high-occupancy-vehicle improvements for use by regional express buses. For more information, see Sound Transit's Planning History.
- Funding plan approved by voters
  - 0.4% sales and use tax
  - 0.3% motor vehicle excise tax (revoked with the passage of I-776, but still being collected due to the pledge of tax revenues for bonds)
  - Both taxes took effect April 1, 1997

# APPROVAL OF SOUND TRANSIT 2

- Vote in November 2008 approved plan and authorized funding within the urban areas of King, Pierce, and Snohomish counties. The vote passed by 57%.
- The Sound Transit 2 plan includes the following:
  - A 36-mile extension of light rail north, east and south of Seattle.
  - Four new Sounder round trips between Tacoma and Seattle.
  - 100,000 more hours of ST Express bus service.
- Funding plan approved by voters
  - An additional 0.5% sales and use tax (0.9% total)
  - Taxes took effect April 1, 2009

# SOUND TRANSIT'S CURRENT ACTIVITIES

### Link light rail

- Sound Transit currently operates a 15.6-mile line from downtown Seattle to Seattle-Tacoma International Airport. The initial section opened in July 2009 and terminated at South 154th Street in Tukwila. In December 2009 the line was completed to Sea-Tac.
- In 2003 Sound Transit launched the 1.6-mile Tacoma Link light rail line connecting the Tacoma Dome district and its regional transit hub with downtown Tacoma. Options are currently being reviewed for expanding Tacoma Link under a partnership partially funded by the Sound Transit 2 ballot measure.
- Sound Transit is currently building a 3.1-mile underground extension of the Central Link system to Seattle's Capitol Hill and University of Washington areas. The project is on schedule to open in 2016.
- The 2008 Sound Transit 2 ballot measure approved 36 miles of additional light rail extensions. Sound Transit is currently working to extend service northward to Northgate, Shoreline, Mountlake Terrace and Lynnwood; eastward to Mercer Island, Bellevue and Redmond's Overlake area; and southward to South 200<sup>th</sup> Street and Kent/Des Moines. Major design work is moving forward in all three corridors toward completing projects by 2023. Sound Transit broke ground on the Northgate extension in 2012 and in 2013 will break ground on extending service to South 200<sup>th</sup> Street.

#### Sounder commuter rail

- Sounder commuter trains operate on more than 82 miles of primarily BNSF-owned track between Lakewood and Everett.
- Sounder South service between Tacoma and Seattle began in the fall of 2000, serving intermediate stations at Puyallup, Sumner, Auburn, Kent and Tukwila. In October 2012 service expanded to South Tacoma and Lakewood. In the coming years, service will expand from 18 to 26 daily trips under funding approved by voters in 2008.
- Sounder North service began in 2003 between Everett, Edmonds and Seattle and expanded to Mukilteo in 2008.

# ST Express regional buses

- Sound Transit offers 25 ST Express regional bus routes serving King, Pierce and Snohomish counties.
- Sound Transit has completed numerous transit center and park-and-ride facilities around the region and worked with WSDOT to complete HOV lane direct access ramps that facilitate transit service.

# JURISDICTION: Regional Transportation Investment District (RTID)

RCW: Chapter 36.120 RCW

# **BACKGROUND**

• The King, Pierce and Snohomish county area, or each county individually, may form a special district to plan and finance certain highway improvements.

- The RTID would be a separate legal entity.
- The district is formed by vote of county councils of multiple contiguous counties, or by a single county, which then must be approved by voters living within the affected area.
- Authorized in King, Pierce, and Snohomish counties only, and may include multiple contiguous counties, or a single county. The district is encouraged to include at least the portion of each member county located within a regional transit authority serving that county.

# **FORMATION**

- Planning Committee formation required by the county councils proposing a RTID. The committee membership is comprised of county council members of each county proposing a RTID. Decisions are made by 60% majority vote based on proportional representation. Secretary of Transportation serves as non-voting member. Seven-member executive board. Planning Committee may dissolve with two-thirds weighted vote of the total Planning Committee membership.
- Planning Committee develops plan for improvements and submits plan to county councils. If a county opts not to participate in the district, but two contiguous counties do proceed, plan is redefined and submitted back to participating counties. If counties adopt plan, plan is submitted to voters.
- If RTID approved by voters, the governing board is comprised of county council members of member counties
- In 2007, the plan developed by the then-existing Planning Committee was required to go on the November 2007 General Election ballot, along with a Sound Transit Phase II proposal, as a single ballot question. The voters rejected this joint proposal, therefore the proposed RTID was not formed.

### **ELIGIBLE PROJECTS**

- Capital improvements to highway of statewide significance (HSS) that adds a lane or new lanes, or repairs or replaces a lane or lanes damaged by the 2001 earthquake;
- Capital improvements to all or portions of a HSS including an extension, and may include certain multimodal capital improvements including approaches, HOV lanes, flyover ramps, park and ride lots, bus pullouts, vanpool vans, buses, and transportation system management improvements;
- Up to 10% of funds may be for capital improvements to all or portions of a city street, county road or existing highway or new highway that intersects with an HSS if: (1) the project is included in a plan that adds capacity to a HSS; (2) the DOT Secretary finds that the project would better relieve congestion than the same expenditure on the HSS; (3) 15% of the cost is paid by the local jurisdiction; (4) the RTID contribution does not exceed \$1 Billion; and (5) the improvements are included in the plan submitted to voters
- No funds may be used for operation, preservation or maintenance of the facility except for toll facilities
  where tolls have been pledged to finance facilities and for traffic mitigation during construction for
  projects in the investment plan.

ON THE WEB  WSDOT's reference page on the Regional Transportation Investment District proposed in 2007.		
(For information on RTID local option taxes, see the <i>Local Taxes section</i> on page 113.)		

<u>JURISDICTION:</u> Regional Transportation Planning Organizations

REQUIRED BY: Chapter 47.80 RCW and chapter 468-86 WAC

### BACKGROUND

• In order to ensure local and regional land use and transportation coordination, cities and counties are authorized to create Regional Transportation Planning Organizations (RTPOs).

- RTPOs are formed through the voluntary association of local governments within a county or within geographically contiguous counties. Each RTPO must meet the following criteria:
  - Encompass at least one complete county.
  - Have a population of at least 100,000 or contain a minimum of three counties.
  - Have as members all counties within the region, and at least 60% of the cities and towns within the region, representing a minimum of 75% of the cities' and towns' populations.
- RTPOs containing a county with a population greater than one million include specific state and local entities as voting members on its executive board (<u>RCW 47.80.060</u>).
- In urbanized areas, RTPOs and MPOs are integrated in the same organization. The exception is Lewis-Clark Valley MPO because it is a bi-state organization.
- RTPOs are encouraged to invite tribal governments to participate in their transportation planning process.
- Once formed, a lead planning agency must be designated to coordinate preparation of the Regional Transportation Plan and carry out the other responsibilities of the RTPO. (One RTPO, QuadCo, rotates this responsibility among the four member counties.)
- RTPOs must have a policy board with representatives from major employers, the Washington State Department of Transportation (WSDOT), transit districts, ports, and member counties and cities. Under RCW 47.80.040, any state legislators that have at least some of the RTPO area as part of their legislative district are *ex officio*, nonvoting policy board members.
- Fourteen RTPOs have been formed that include 37 of the 39 counties. San Juan County and Okanogan County are not part of an RTPO.

# **PROGRAM**

- Establish guidelines pursuant <u>RCW 47.80.026</u> that provide specific direction for the development and evaluation of the transportation elements of local comprehensive plans.
- Prepare and periodically update a transportation strategy for the region.
- Prepare a Regional Transportation Plan as set forth in RCW 47.80.030 that is consistent with applicable countywide planning policies for those counties fully planning under the Growth Management Act (GMA) (RCW 36.70A).
- Certify that the transportation element of comprehensive plans adopted by counties, cities, and towns within the region reflect the guidelines and principles developed by the RTPO and are consistent with the Regional Transportation Plan.
- Where appropriate, certify that countywide planning policies are consistent with the Regional Transportation Plan.
- Develop a six-year regional transportation improvement program in cooperation with WSDOT, operators of public transportation services, and local governments in the region.

- Certify that the six-year capital facility plans (RCW 36.70A.070) developed by cities and counties for street and road improvements and six-year capital and service improvement plans developed by transit agencies are consistent with the regional transportation plan.
- Review level of service methodologies used by cities and counties planning under the GMA to promote a consistent regional evaluation of transportation facilities and corridors. Work to develop level of service standards or alternative measures (RCW 47.80.023).
- Review the regional transportation plan biennially for currency and send documentation of the review to WSDOT.
- WSDOT's Transportation Planning Office has the following responsibilities:
  - Establish minimum standards for regional transportation plans. (Chapter 468-86 WAC and requirements defined by the GMA)
  - Facilitate coordination among RTPOs.
  - Provide general administrative oversight.
  - Identify and jointly plan improvements and strategies within corridors providing regional or statewide movement of people and goods, through the regional planning process and state planning efforts.
- WSDOT's Local Programs Division administers project funds and ensures expenditures meet applicable requirements.

# **FUNDING**

RTPO funding for planning activities is allocated by WSDOT according to RCW 47.80.050.

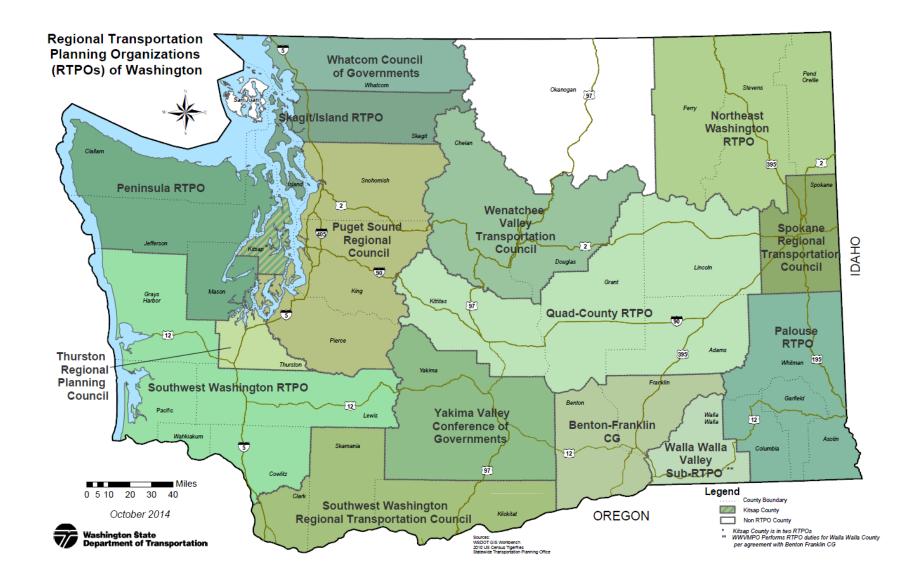
The 2013-2015 biennial transportation budget appropriated \$4.4 million for the RTPO program. RTPOs must submit an annual work program to WSDOT.

This appropriation was distributed, as agreed to among the WSDOT and RTPOs, in two parts:

- \$2.4 million for regional transportation planning. Each RTPO receives \$15,000 for each county within the RTPO. The remaining funds were distributed based on population.
- \$2 million for participation in statewide long-range transportation planning. Each RTPO receives an annual allotment portion dependent the status of the MPO located within its boundary and each MPO's federally classified type:
  - o Transportation Management Areas (200,000 population) received \$50,000,
  - o MPOs between 50,000 and 199,999 population received \$30,000, and
  - o Non-metropolitan RTPOs received \$10,000
  - The remainder was distributed on a per-capita basis

# ON THE WEB

WSDOT webpage: What is an RTPO? MPO/RTPO Directory



<u>JURISDICTION:</u> Transportation Benefit Districts (TBD)

RCW: Chapter 36.73

### BACKGROUND

 Cities and counties may establish TBDs to fund capital improvements and operation of city streets, county roads and state highways, high capacity transportation systems, public transportation, and other transportation programs of regional or statewide significance including transportation demand management.

- In addition to individual city/county TBDs, counties or cities may create a multi-jurisdiction TBD through interlocal agreement. Multi-jurisdiction TBDs may include all or portions of cities, counties, transit districts, or port districts, with the approval of those agencies.
- Creation of the district requires a public hearing and a finding of public interest for formation.
- The governing body of a TBD is the legislative authority of the city or county creating the district, acting in an ex-officio and independent capacity. A multi-jurisdiction district must have at least a five member governing body, with at least one member from each participating jurisdiction. Alternatively, under certain circumstances, a multi-jurisdiction district may be governed by the metropolitan planning organization serving the district.
- Ownership of the facilities revert to appropriate jurisdictions after improvements are made.
- A Quick View of Jurisdictions with TBDs may be found on the MRSC website

# **FUNDING**

- Single-year, voter-approved excess property tax levies
- Multi-year, voter-approved excess property tax levies for bond redemption
- General obligation bonds and revenue bonds
- A voter-approved sales tax of up to 0.2%, which may not exceed a ten-year period without voter reauthorization (unless the revenues are dedicated to the repayment of debt, such as general obligation bonds, in which case the sales tax may exceed a ten-year period)
- A \*voter-approved annual motor vehicle fee of up to \$100 (\*except for passenger- only ferry transportation improvements, up to \$20 may be imposed without voter approval if imposed in a jurisdiction-wide TBD)
- With voter approval, vehicle tolling; however, tolls on state routes must be administered by WSDOT.
   All tolls potentially impacting state facilities must be approved by the state Transportation
   Commission.
- Local Improvement District formation
- Border area motor fuel/special fuel excise tax (only for a district that has an international border crossing within its boundaries)
- Commercial and industrial development fees related to transportation projects
- Acceptance of gifts, grants, and donations

(For information on TBD Local Option Taxes, see the *Local Taxes section* on page 113.)

# ON THE WEB

Municipal Research and Services Center (MRSC) webpage on TBDs

# <u>JURISDICTION:</u> City Transportation Authority (Monorail Transportation)

RCW: Chapter 35.95A

### BACKGROUND

• Separate municipal corporation created to provide a public monorail function

- Formed in a city with a population greater than 300,000 in one of two ways:
  - By an ordinance proposed by the city council, which is then approved by a majority vote of city voters; or
  - By a petition submitted by 1% of the qualified city voters of the city, which is then approved by a majority vote of city voters
- Boundaries are designated by the ordinance creating the authority and do not have to be citywide

### FUNDING

- Taxes (must be voter-approved)
  - Motor vehicle excise tax up to 2.5% (excludes new vehicles)
  - Sales and use tax on retail car rentals up to 1.944%
  - Vehicle fee upon vehicle re-licensing up to \$100
- Other revenue sources: fares, excess levies on property, general obligation bonds, revenue bonds, regular property taxes (up to \$1.50 per \$1,000 of assessed property value)

# <u>APPROVAL OF SEATTLE POPULAR MONORAIL AUTHORITY (formally City Transportation Authority - CTA)</u>

- Vote in November 2002 within the City of Seattle approved the creation of the CTA, the plan to build the green line, and funding. The vote passed by 50.23%.
- The Seattle Popular Monorail Authority plan approved by voters included the following:
  - An initial 14-mile monorail line from Ballard and West Seattle to downtown Seattle. Service was expected to begin in December 2007
  - Four additional lines were planned to be proposed totaling 44 miles
  - Initiative 83, the monorail recall, was defeated by voters in November 2004
- Funding plan approved by Seattle voters
  - 1.4% motor vehicle excise tax on vehicle re-licensing
  - Collection of the motor vehicle excise tax began in June 2003 and was set at 0.85% for the initial planning year. The full 1.4% began being assessed on vehicles with renewal dates of June 1, 2004, and later (now repealed).

# <u>TERMINATION OF SEATTLE POPULAR MONORAIL AUTHORITY (formally City Transportation Authority - CTA)</u>

- Vote in November 2005 within the City of Seattle rejected a shortened monorail project and funding for it. The vote passed by more than 60.0%.
- Provisions of the ballot measure required termination of the Seattle Popular Monorail project and dissolution of the Authority after payment of outstanding debt.
- Collection of the motor vehicle excise tax was terminated as of August 1, 2006.

